### **JOINT PUBLIC NOTICE**

May 11, 2015

United States Army Corps of Engineers New Orleans District Regulatory Branch Post Office Box 60267 New Orleans, Louisiana 70160-0267 State of Louisiana Department of Environmental Quality Water Quality Certifications Section Post Office Box 4313 Baton Rouge, Louisiana 70821-4313

(504) 862-1217 Project Manager Kenny Blanke Kenneth.G.Blanke@usace.army.mil MVN 2013-1609-CQ (225) 219-3225
Project Manager
Ms. Elizabeth Hill
WQC Application Number
WQC 150505-05

Interested parties are hereby notified that a permit application has been received by the New Orleans District of the U.S. Army Corps of Engineers pursuant to: [X] Section 10 of the Rivers and Harbors Act of March 3, 1899 (30 Stat. 1151; 33 USC 403); and/or [X] Section 404 of the Clean Water Act (86 Stat. 816; 33 USC 1344).

Application has also been made to the Louisiana Department of Environmental Quality, Office of Environmental Services, for a Water Quality Certification (WQC) in accordance with statutory authority contained in LRS30:2074 A(3), and provisions of Section 401 of the Clean Water Act (P.L.95-17).

### FLOOD PROTECTION WALL FOR EXISTING SORRENTO BRINE STORAGE FACILITY IN ASCENSION PARISH

**NAME OF APPLICANT**: ExxonMobil Pipeline Company, c/o Providence Engineering, Attn: Lee Womack, 1201 Main Street, Baton Rouge, Louisiana 70802.

**LOCATION OF WORK**: Located on the existing ExxonMobil Sorrento Brine Storage Facility site, along an approximate 12.48-acre expansion area, in Sections 14 and 15, Township 10 South, Range 4 East, located northeast of the intersection of Interstate 10 and U.S. Hwy 61, at 47807 Louisiana Highway 3140, near Sorrento, Louisiana, in ASCENSION Parish, as shown on the enclosed drawings (Latitude 30.172708 N Longitude -90.787775 W). This project is located in USGS Hydrologic Unit Code (HUC) 08070204- Lake Maurepas HUC.

CHARACTER OF WORK: Construct an approximate 3,140-linear foot flood protection wall around the existing ExxonMobil Sorrento Brine Facility. The proposed project consists of the installation and maintenance of a steel sheet pile wall, the temporary construction and use of two access roads, three road ramps to raise the elevation of the existing road to the proposed sheet piling constructed elevation, four metalith barriers installed at third party existing utility crossings, and two aggregate flood basins equipped with flood control pumps. Approximately 8.64 acres of the 12.48-acre project area are subject to the Corps' jurisdiction. Approximately 0.14 acre of emergent wetlands, 0.03 acre of scrub-shrub wetlands, 0.82 acre of forested wetlands, and 1.05 acres of cypress swamp wetlands would be temporarily impacted as a result of access road construction and/or temporary construction impacts. Approximately 0.38 acre of emergent wetlands, 0.48 acre of scrub-shrub wetlands, 0.09 acre of forested wetlands, and 0.08 acre of cypress swamp would be permanently impacted as a result of project implementation. Approximately 5.57 acres of Other Waters of the U.S. would be impacted as a

result of the project. Approximately 2,680 cubic yards of earthen fill material and approximately 1,867 cubic yards of hauled in material (asphalt, concrete, etc.) are to be utilized during project construction and placed as fill in jurisdictional areas. Approximately 3,836 cubic yards of native material would be excavated as a result of the construction of the two flood basins. The applicant has claimed that the project has been designed to avoid and minimize impacts as much as possible. The applicant is proposing to compensate for the unavoidable impact by purchasing mitigation credits from an approved mitigation bank.

The comment period for the Department of the Army Permit and the Louisiana Department of Environmental Quality WQC will close **20 days** from the date of this joint public notice. Written comments, including suggestions for modifications or objections to the proposed work, stating reasons thereof, are being solicited from anyone having interest in this permit and/or this WQC request and must be mailed so as to be received before or by the last day of the comment period. Letters concerning the Corps of Engineers permit application must reference the applicant's name and the Permit Application Number, and be mailed to the Corps of Engineers at the address above, ATTENTION: REGULATORY BRANCH. Individuals or parties may request an extension of time in which to comment on the proposed work by writing to the project manager or clicking on the project manager's name on the public notice grid on the web page. Any request must be specific and substantively supportive of the requested extension, and received by this office prior to the end of the initial comment period. The Section Chief will review the request and the requestor will be promptly notified of the decision to grant or deny the request. If granted, the time extension will be continuous to the initial comment period and, inclusive of the initial comment period, will not exceed a total of 30 calendar days. Letters concerning the Water Quality Certification must reference the applicant's name and the WQC Application number and be mailed to the Louisiana Department of Environmental Quality at the address above.

The application for this proposed project is on file with the Louisiana Department of Environmental Quality and may be examined during weekdays between 8:00 a.m. and 4:30 p.m. Copies may be obtained upon payment of costs of reproduction.

#### **Corps of Engineers Permit Criteria**

The decision whether to issue a permit will be based on an evaluation of the probable impacts, including cumulative impacts of the proposed activity on the public interest. That decision will reflect the national concern for both protection and utilization of important resources. The benefit which reasonably may be expected to accrue from the proposal must be balanced against its reasonably foreseeable detriments. All factors which may be relevant to the proposal will be considered including the cumulative effects thereof; among those are conservation, economics, aesthetics, general environmental concerns, wetlands, historic properties, fish and wildlife values, flood hazards, floodplain values, land use, navigation, shoreline erosion and accretion, recreation, water supply and conservation, water quality, energy needs, safety, food and fiber production, mineral needs, considerations of property ownership and, in general, the needs and welfare of the people.

The U.S. Army Corps of Engineers is soliciting comments from the public, federal, state, and local agencies and officials, Indian Tribes, and other interested parties in order to consider and evaluate the impacts of this proposed activity. Any comments received will be considered by the U.S. Army Corps of Engineers to determine whether to make, modify, condition, or deny a permit for this proposal. To make this decision, comments are used to assess impacts on endangered species, historic properties, water quality, general environmental effects, and other public interest factors listed above. Comments are used in the preparation of an Environmental Assessment and/or an Environmental Impact Statement pursuant to the National Environmental Policy Act. Comments are also used to determine the need for a public hearing and to determine the overall public interest of the proposed activity.

The New Orleans District is unaware of properties listed on the National Register of Historic Places near the proposed work. The possibility exists that the proposed work may damage or destroy presently unknown archeological, scientific, prehistorical, historical sites, or data. Issuance of this public notice solicits input from the State Archeologist and State Historic Preservation Officer regarding potential impacts to cultural resources.

Our initial finding is that the proposed work would neither affect any species listed as endangered by the U.S. Departments of Interior or Commerce, nor affect any habitat designated as critical to the survival and recovery of any endangered species. Utilizing Standard Local Operating Procedure for Endangered Species in Louisiana (SLOPES), dated October 22, 2014, between the U.S. Army Corps of Engineers, New Orleans and U.S. Fish and Wildlife Service, Ecological Services Office, the Corps has determined that the proposed activity would have no effect on any listed species.

This notice initiates the Essential Fish Habitat (EFH) consultation requirements of the Magnuson-Stevens Fishery Conservation and Management Act. The applicant's proposal would result in the destruction or alteration of <u>NA</u> acres of EFH utilized by various life stages of red drum and penaeid shrimp. Our initial determination is that the proposed action would not have a substantial adverse impact on EFH or federally managed fisheries in the Gulf of Mexico. Our final determination relative to project impacts and the need for mitigation measures is subject to review by and coordination with the National Marine Fisheries Service.

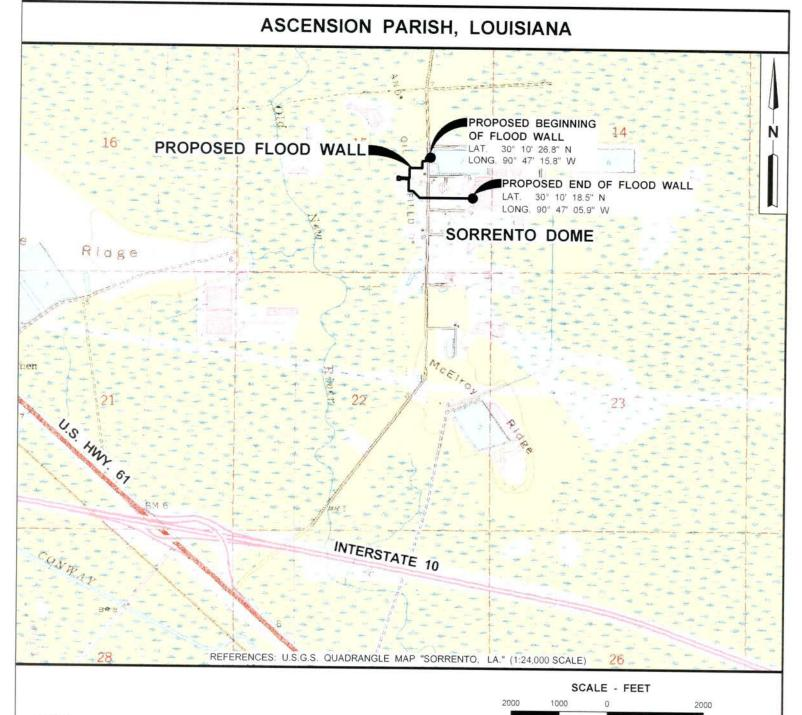
If the proposed work involves deposits of dredged or fill material into navigable waters, the evaluation of the probable impacts will include the application of guidelines established by the Administrator of the Environmental Protection Agency. Also, a certification that the proposed activity will not violate applicable water quality standards will be required from the Department of Environmental Quality, Office of Environmental Services, before a permit is issued.

Any person may request, in writing, within the comment period specified in this notice, that a public hearing be held to consider this application. Requests for public hearings shall state, with particularity, the reasons for holding a public hearing.

You are requested to communicate the information contained in this notice to any other parties whom you deem likely to have interest in the matter.

JOHN M. HERMAN Chief, Central Evaluation Section Regulatory Branch

Enclosure



#### NOTE:

THESE PLANS WERE PREPARED SOLELY FOR ACQUISITION OF REGULATORY PERMITS AND DO NOT REPRESENT ENGINEERING OR CONSTRUCTION DRAWINGS.

SEE SHEET 12 OF 12 FOR GENERAL NOTES AND REFERENCES.



## COM THE PAR CON THIS AS I CHA

1" = 2000'

THIS DRAWING WAS PREPARED SOLELY FOR USE BY EXXONMOBIL PIPELINE COMPANY IN CONJUNCTION WITH THE SPECIFIC PROJECT DESIGNATED IN THE TITLE BLOCK. USE FOR ANY OTHER PURPOSE, OR USE BY ANY OTHER PARTY SHALL BE AT USER'S SOLE RISK WITHOUT ANY LIABILITY TO HYDRO CONSULTANTS.

THIS DRAWING DOES NOT DEPICT THE RESULTS OF A BOUNDARY SURVEY AS DEFINED BY THE LOUISIANA ADMINISTRATIVE CODE, TITLE 46, PART LXI, CHAPTER 29.

THIS DRAWING IS THE PROPERTY OF HYDRO CONSULTANTS, INC. AND ANY REVISIONS MADE WITHOUT THE WRITTEN AUTHORIZATION OF THE SUPERVISING PROFESSIONAL WILL VOID THE SEAL WHICH HE HAS PLACED HEREON.

### Hydr O-PREPARED BY: Consultants, inc.

10275 SIEGEN LANE - BATON ROUGE, LOUISIANA - (225) 766-4422

| ŀ | - /4 | 0275 SIEGEN LAN | IE - BATON ROUGE, LOUISIANA - | (225) 765-4422 | ?     |        |   |
|---|------|-----------------|-------------------------------|----------------|-------|--------|---|
|   | REV. | DATE            | DESCRIPTION                   | DRAWN          | CHKD. | APPD.  |   |
| - | 0    | 2/27/15         | ISSUED DRAWING                | CAH            | WAM   | MEG IR | L |

#### **E**xonMobil Pipeline Company

**ENGINEERING** 

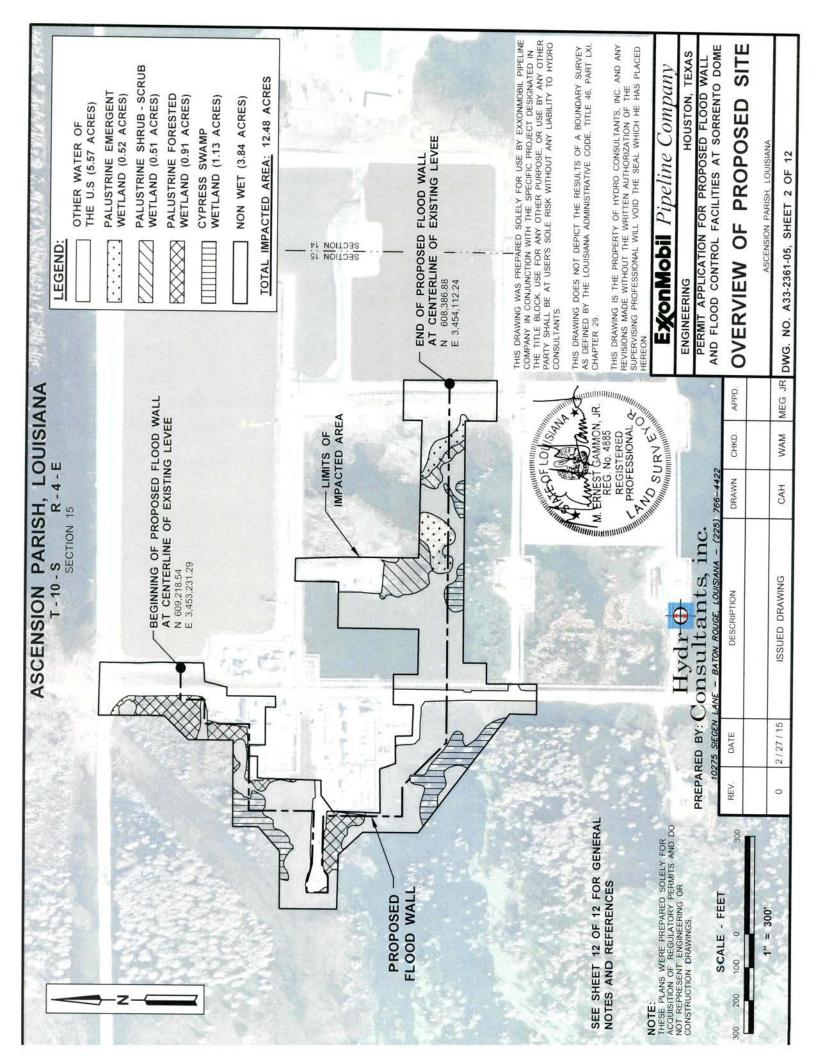
HOUSTON, TEXAS

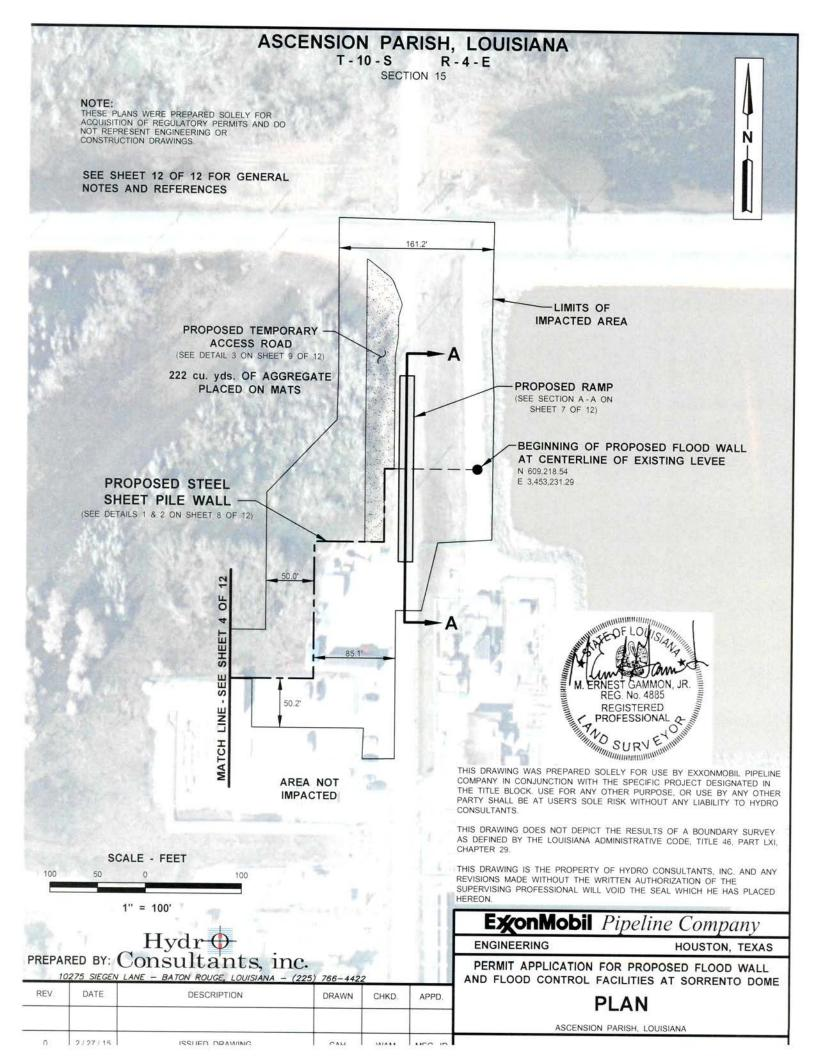
PERMIT APPLICATION FOR PROPOSED FLOOD WALL AND FLOOD CONTROL FACILITIES AT SORRENTO DOME

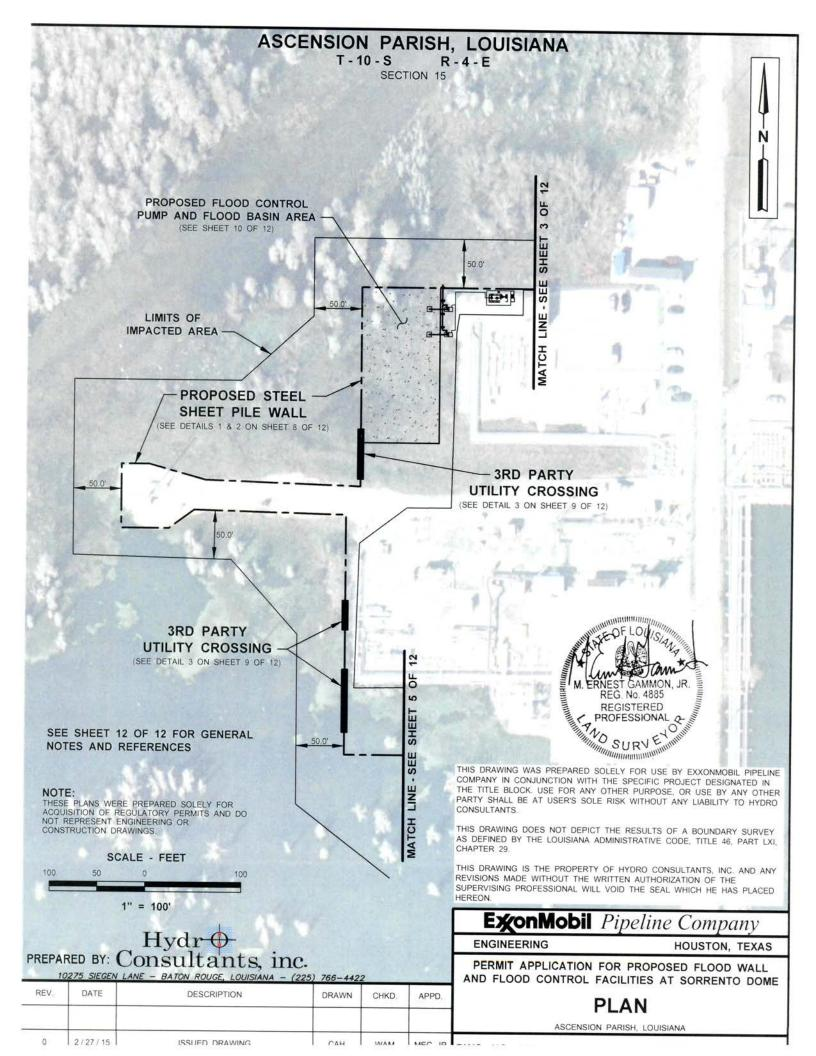
#### VICINTIY MAP

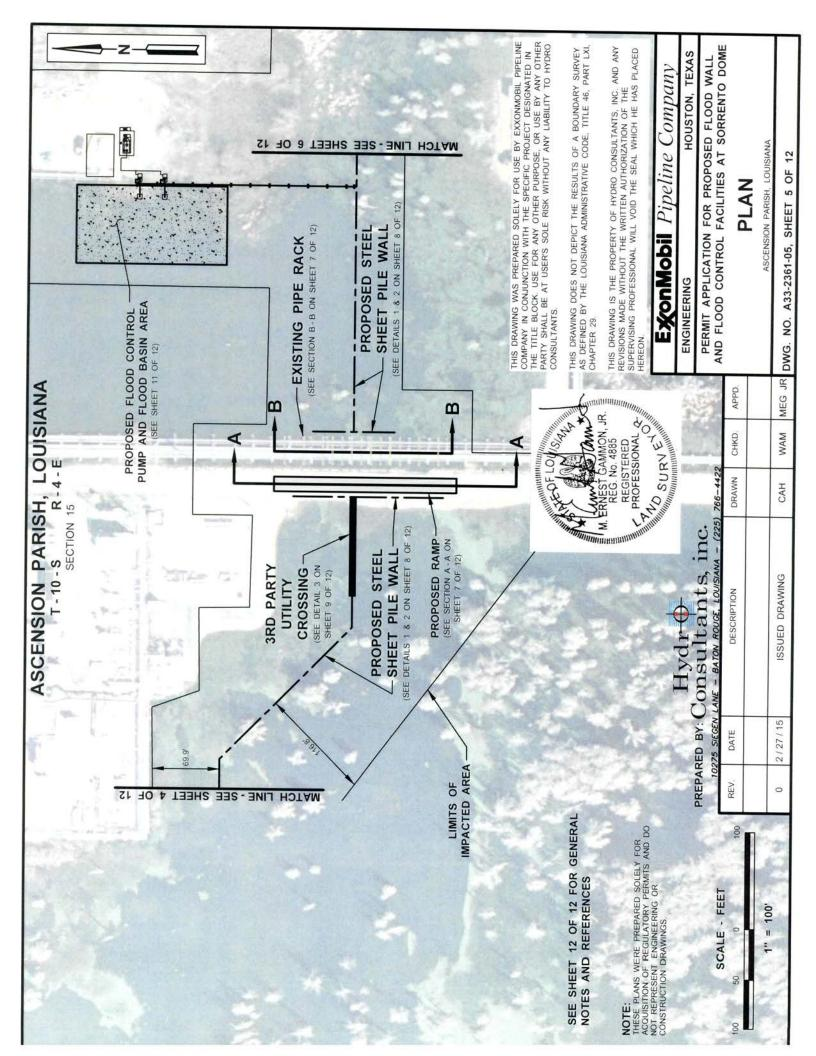
ASCENSION PARISH, LOUISIANA


DWG NO A33 2364 NE SHEET 4 OF 42






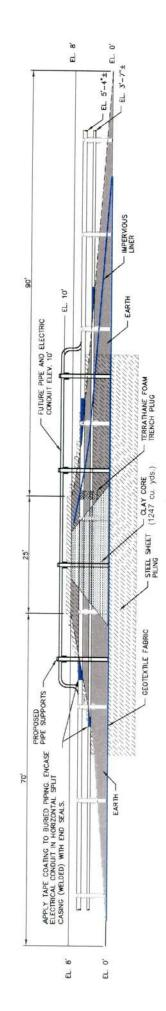






# ASCENSION PARISH, LOUISIANA





# SECTION B - B

TYPICAL TRANSITION BERM NOT TO SCALE

M. ERNEST GAMMON JR. REGISTERED R

 $\frac{\mathrm{Hydr}\, \Phi}{\mathrm{PREPARED}\,\,\mathrm{BY:}\,\mathrm{Consultants,\,inc.}}$ 

SEE SHEET 12 OF 12 FOR GENERAL NOTES AND REFERENCES

THESE PLANS WERE PREPARED SOLELY FOR ACQUISITION OF REGULATORY PERMITS AND DO NOT REPRESENT ENGINEERING OR CONSTRUCTION DRAWINGS.

10275 SIEGEN LANE – BATON ROUGE, LOUISIANA – (225) 766–4422

 REV.
 DATE
 DESCRIPTION
 DRAWN
 CHKD.
 APPD.

 0
 2/27/15
 ISSUED DRAWING
 CAH
 WAM
 MEG JI

THIS DRAWING WAS PREPARED SOLELY FOR USE BY EXXONMOBIL PIPELINE COMPANY IN CONJUNCTION WITH THE SPECIFIC PROJECT DESIGNATED IN THE TITLE BLOCK. USE FOR ANY OTHER PURPOSE, OR USE BY ANY OTHER PARTY SHALL BE AT USER'S SOLE RISK WITHOUT ANY LIABILITY TO HYDRO CONSULTANTS.

THIS DRAWING DOES NOT DEPICT THE RESULTS OF A BOUNDARY SURVEY AS DEFINED BY THE LOUISIANA ADMINISTRATIVE CODE, TITLE 46, PART LXI, CHAPTER 29.

THIS DRAWING IS THE PROPERTY OF HYDRO CONSULTANTS, INC. AND ANY REVISIONS MADE WITHOUT THE WRITTEN AUTHORIZATION OF THE SUPERVISING PROFESSIONAL WILL VOID THE SEAL WHICH HE HAS PLACED HEREON.

# **EXonMobil** Pipeline Company

ENGINEERING

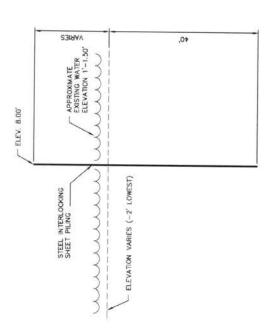
HOUSTON, TEXAS

PERMIT APPLICATION FOR PROPOSED FLOOD WALL AND FLOOD CONTROL FACILITIES AT SORRENTO DOME

# SECTIONS A - A & B - B

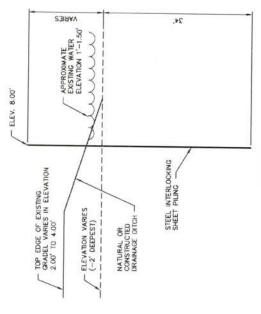
MEG JR DWG. NO. A33-2361-05, SHEET 7 OF 12

## LOUISIANA PARISH, ASCENSION




### DETAIL 1

TYPICAL SHEET PILING DETAIL (OPEN WATER INSTALL) NOT TO SCALE



### DETAIL

TYPICAL SHEET PILING DETAIL (LAND INSTALL) NOT TO SCALE



THESE PLANS WERE PREPARED SOLELY FOR ACQUISITION OF REGULATORY PERMITS AND DO NOT REPRESENT ENGINEERING OR CONSTRUCTION DRAWINGS.

SEE SHEET 12 OF 12 FOR GENERAL

NOTES AND REFERENCES

THIS DRAWING WAS PREPARED SOLELY FOR USE BY EXXONMOBIL PIPELINE COMPANY IN CONJUNCTION WITH THE SPECIFIC PROJECT DESIGNATED IN THE TITLE BLOCK. USE FOR ANY OTHER PURPOSE, OR USE BY ANY OTHER PARTY STALL BE AT USER'S SOLE RISK WITHOUT ANY LIABILITY TO HYDRO CONSULTANTS.

THIS DRAWING DOES NOT DEPICT THE RESULTS OF A BOUNDARY SURVEY AS DEFINED BY THE LOUISIANA ADMINISTRATIVE CODE, TITLE 46, PART LXI, CHAPTER 29.

THIS DRAWING IS THE PROPERTY OF HYDRO CONSULTANTS, INC. AND ANY REVISIONS MADE WITHOUT THE WRITTEN AUTHORIZATION OF THE SUPERVISING PROFESSIONAL WILL VOID THE SEAL WHICH HE HAS PLACED HEREON

# Pipeline Company **E**%onMobil

ENGINEERING

HOUSTON, TEXAS

AND FLOOD CONTROL FACILITIES AT SORRENTO DOME PERMIT APPLICATION FOR PROPOSED FLOOD WALL

APPD.

CHKD.

DRAWN

SIEGEN LANE - BATON ROUGE, LOUISIANA - (225) 766-4422

DESCRIPTION

DATE

REV.

PREPARED BY: Consultants, inc.

 $Hydr \Theta$ 

## AND DETAILS

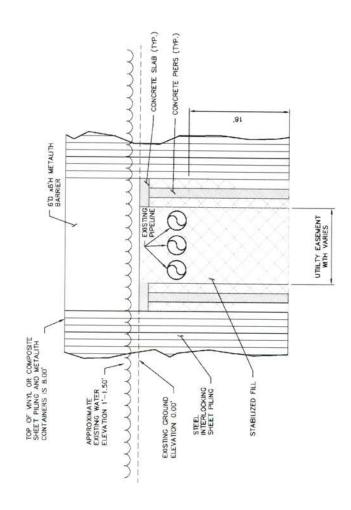
ASCENSION PARISH, LOUISIANA

|                 | 12           |
|-----------------|--------------|
|                 | OF           |
| ı               | œ            |
|                 | SHEET        |
| 7               | A33-2361-05, |
|                 | NO.          |
| Section Section | M DWG        |
| į               | 2            |
| 01.             | MEG          |
| 14144           | WAM          |

CAH

| ISSUED DRAWING |
|----------------|
| 2/27/15        |
| 0              |

# LOUISIANA PARISH, ASCENSION



- EX. ACCESS ROAD 444 cu. yds. OF GRANULAR FILL 1' OF GRANULAR FILL EX. TIMBERMAT UNDER EX. ROAD TYPICAL ACCESS ROAD CROSS SECTION NOT TO SCALE KERKERKEKKEKKEKKEKEKEKEKEKE GEOTEXTILE FABRIC -DETAIL TIMBERMATS ON TOP OF EXISTING SURFACE AT GROUND ELEVATION SANDBAG FLOOD WALL EX. WETLAND AREA

## DETAIL

3RD PARTY UTILITY CROSSING CROSS SECTION NOT TO SCALE

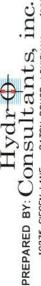
# DETAIL 3 TOTAL FOR ALL SITES

993 cu. yds. FOR EXCAVATION 1433 cu. yds. OF SOIL FILL

THESE PLANS WERE PREPARED SOLELY FOR ACQUISITION OF REGULATORY PERMITS AND DO NOT REPRESENT ENGINEERING OR CONSTRUCTION DRAWINGS.

SEE SHEET 12 OF 12 FOR GENERAL

NOTES AND REFERENCES



10275 SIEGEN LANE – BATON ROUGE, LOUISIANA – (225) 766–4422

APPD. WAM CHKD DRAWN CAH ISSUED DRAWING DESCRIPTION 2/27/15 DATE REV. 0

THIS DRAWING WAS PREPARED SOLELY FOR USE BY EXXONMOBIL PIPELINE COMPANY IN CONJUNCTION WITH THE SPECIFIC PROJECT DESIGNATED IN PHE TITLE BLOCK. USE FOR ANY OTHER PURPOSE, OR USE BY ANY OTHER PARTY SHALL BE AT USER'S SOLE RISK WITHOUT ANY LIABILITY TO HYDRO CONSULTANTS.

THIS DRAWING DOES NOT DEPICT THE RESULTS OF A BOUNDARY SURVEY AS DEFINED BY THE LOUISIANA ADMINISTRATIVE CODE, TITLE 46, PART LXI, CHAPTER 29.

THIS DRAWING IS THE PROPERTY OF HYDRO CONSULTANTS, INC. AND ANY REVISIONS MADE WITHOUT THE WRITTEN AUTHORIZATION OF THE SUPERVISING PROFESSIONAL WILL VOID THE SEAL WHICH HE HAS PLACED HEREON.

# Pipeline Company **E**%onMobil

OURV EXUITING

HINTA SURVEY

**PROFESSIONAL** REGISTERED

INEST GAMMON, JR. REG. No. 4885

AND THE PROPERTY OF THE PARTY O

THE DELL

ENGINEERING

HOUSTON, TEXAS

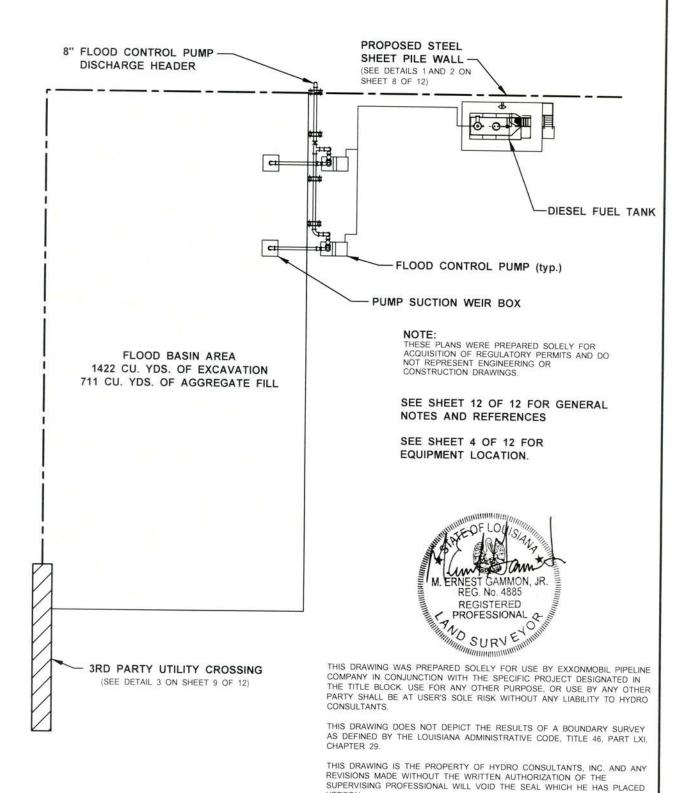
AND FLOOD CONTROL FACILITIES AT SORRENTO DOME PERMIT APPLICATION FOR PROPOSED FLOOD WALL

# DETAILS 3 AND

ASCENSION PARISH, LOUISIANA

DWG. NO. A33-2361-05, SHEET 9 OF 12 MEG JR

### ASCENSION PARISH, LOUISIANA



PREPARED BY: Consultants, inc.

| 10273 SIEGEN LANE - BATON ROUGE, LOUISIANA - (225) |           |                  | 766-4422 |          |           |         |
|--|-----------|------------------|----------|----------|-----------|---------|
| REV.   | DATE      | DESCRIPTION      |          | DRAWN    | CHKD.     | APPD.   |
|  |           |                  |          |          |           |         |
| 0  | 2 (27 (46 | 1001150 00111111 |          | 72/08/08 | V\$264525 | Gassien |

#### **ExonMobil** Pipeline Company

HEREON


HOUSTON, TEXAS

PERMIT APPLICATION FOR PROPOSED FLOOD WALL AND FLOOD CONTROL FACILITIES AT SORRENTO DOME

> PROPOSED PUMP SITE AND FLOOD BASIN AREA

ASCENSION PARISH, LOUISIANA

### ASCENSION PARISH, LOUISIANA



Hydr  $\Phi$ PREPARED BY: Consultants, inc.

|      | 0275 SIEGEN LA | (225) 766-4422 | 766-4422 |       |       |  |
|------|----------------|----------------|----------|-------|-------|--|
| REV. | DATE           | DESCRIPTION    | DRAWN    | CHKD. | APPD. |  |
|      |                |                |          |       |       |  |
| n    | 2/27/15        | ISSUED DRAWING | 0.411    |       |       |  |

#### **ExonMobil** Pipeline Company

SUPERVISING PROFESSIONAL WILL VOID THE SEAL WHICH HE HAS PLACED

HEREON

HOUSTON, TEXAS

PERMIT APPLICATION FOR PROPOSED FLOOD WALL AND FLOOD CONTROL FACILITIES AT SORRENTO DOME

PROPOSED PUMP SITE AND FLOOD BASIN AREA

ASCENSION PARISH, LOUISIANA

# LOUISIANA PARISH, ASCENSION

PROPOSED STEEL SHEET PILING MARSH BUGGY LIMITS OF IMPACTED AREA 12' x 30' WORK BARGE

NORTH ARROW REFERS TO THE LOUISIANA STATE PLANE COORDINATE SYSTEM, SOUTH ZONE (NORTH AMERICAN DATUM OF 1983 (NAD 83)), BASED ON RTK GPS OBSERVATIONS USING LSU C4G REAL TIME NETWORK

ELEVATIONS ARE REFERENCED TO THE NORTH AMERICAN VERTICAL DATUM (N.A.V.D. 88), BASED ON RTK GPS OBSERVATIONS USING LSU C4G REAL TIME

PARISH, SECTION, TOWNSHIP, AND RANGE SCALED FROM REFERENCED U.S.

GEOLOGICAL SURVEY QUADRANGLE MAP

DISTANCES IN FEET BY HORIZONTAL MEASUREMENT

NETWORK CORRECTIONS

CORRECTIONS

LOCATION OF ANY SECTION LINES DEPICTED HEREON SHALL BE CONSIDERED APPROXIMATE AND SHOULD BE USED SOLELY FOR ORIENTATION PURPOSES.

VARIES (50' TO 280'±)

# EQUIPMENT CROSS SECTION

THE PROPOSED FLOOD WALL AND FLOOD CONTROL FACILITIES LOCATION AND DIMENSIONS SHOWN ARE APPROXIMATE BASED ON DATA PROVIDED BY EXXONMOBIL PIPELINE COMPANY.

U.S. GEOLOGICAL SURVEY QUADRANGLE MAP "SORRENTO, LA." REVISED 1980

REFERENCES

EXXONMOBIL PIPELINE COMPANY DRAWING ENTITLED "SORRENTO FLOOD

AERIAL PHOTOGRAPHY DATED FEBRUARY 5, 2014.

PROTECTION EQUIPMENT FLOOD EXHIBIT", DRAWING NO. STV

EXHIBIT 4B-06-27-13, DATED SEPTEMBER 23, 2013.

EXXONMOBIL PIPELINE COMPANY DRAWING ENTITLED "SORRENTO FLOOD STUDY EMBANKMENT AND SHEET PILE SECTIONS AND DETAILS", DRAWING NO. 38-16284-C-102, REVISED JANUARY 5, 2015.

EXXONMOBIL PIPELINE COMPANY DRAWING ENTITLED "SORRENTO FLOOD STUDY SHEET PILE PLUG OPTIONS - UTILITY CROSSINGS", DRAWING NO.

38-16284-C-103, REVISED JANUARY 5, 2015.

EXXONMOBIL PIPELINE COMPANY DRAWING ENTITLED "SORRENTO FLOOD STUDY CONCEPTUAL SITE PLAN" DRAWING NO. 38-16284-C-101, REVISED

JANUARY 5, 2015.

THESE PLANS WERE PREPARED SOLELY FOR ACQUISITION OF REGULATORY PERMITS AND DO NOT REPRESENT ENGINEERING OR CONSTRUCTION DRAWINGS.

THIS DRAWING DOES NOT DEPICT THE RESULTS OF A BOUNDARY SURVEY AS DEFINED BY THE LOUISIANA ADMINISTRATIVE CODE, TITLE 46, PART LXI, CHAPTER 29.

PIPELINE COMPANY IN CONJUNCTION WITH THE SPECIFIC PROJECT DESIGNATED IN THE TITLE BLOCK, USE FOR ANY OTHER PURPOSE, OR USE BY ANY OTHER PARTY SHALL BE AT USER'S SOLE RISK WITHOUT

ANY LIABILITY TO HYDRO CONSULTANTS.

THIS DRAWING WAS PREPARED SOLELY FOR USE BY EXXONMOBIL

THIS DRAWING IS THE PROPERTY OF HYDRO CONSULTANTS, INC. AND ANY REVISIONS MADE WITHOUT THE WRITTEN AUTHORIZATION OF THE SUPERVISING PROFESSIONAL WILL VOID THE SEAL WHICH HE HAS PLACED HEREON.

# Pipeline Company ExconMobil

ENGINEERING

HOUSTON, TEXAS

AND FLOOD CONTROL FACILITIES AT SORRENTO DOME PERMIT APPLICATION FOR PROPOSED FLOOD WALL

GENERAL NOTES AND REFERENCES

ASCENSION PARISH, LOUISIANA

DWG. NO. A33-2361-05, SHEET 12 OF 12

MEG JR

WAM

CAH

ISSUED DRAWING

0

APPD.

CHKD.

766-4422 DRAWN (225)PREPARED BY: Consultants, inc. 10275 SIEGEN LANE - BATON ROUGE, LOUISIANA DESCRIPTION 2/27/15 DATE

REV.

 $\operatorname{Hydr} \Phi$ 

EXXONMOBIL PIPELINE COMPANY DRAWING ENTITLED "PROPOSED ADDITIONAL WELLS AND TOPOGRAPHIC FEATURES NEAR SORRENTO DOME", DRAWING NO.

C33-260-25, DATED JULY 12, 2000.

AND SURVEY CANNING SU 9 THE THE PARTY OF T